Akustikwunde



lücklich bei akzenta. akzenta

O2 BRUCH

You could almost serve coffee and cake, so close do the trains run to the houses in Kaiserstraße. The railway opened in 1901, but many of the buildings on the street are from a later date. Their inhabitants have found a way of getting along with Wuppertal's poltergeist.



ABOVE RIGHT Three suspension monorail trains in the Vohwinkel depot: (from left to right) Generation 72, the Emperor's Carriage (Kaiserwagen), Generation 15

BELOW RIGHT The elephant herd is one of the many ttractions in Wuppertal's Green Zoo





HE EMPEROR RIDES THE SUSPENSION MONORAIL

October 24th 1900, Kaiser Wilheln nd his consort Auguste took a test ride te suspension monorail. At that time, on ne western section was completed. T ervice for ordinary passengers began c Aarch 1st 1901.

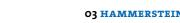
UFFI JUMPS OUT OF THE SUSPENSIO IONORAIL

ne elephant Tuffi jumped out of a tr nto the Wupper near the station Adle rücke on July 21st 1950. The elephant's r the suspension monorail was inten advertising, but it became scared, bro en the side of the carriage and plu to the Wupper. Fortunately, Tuffi red only a bruise. Souvenirs of Tuffi a ne suspension monorail are available fr vw.wuppershop.de.



01 VOHWINKEL

railway terminus in Vohwinkel is considerably larger than the other stations. Photographers often come to the platform for the view of the narrow Kaiserstraße, into which the supports and rails have been squeezed. Original parts of the supports and trains have been restored and are displayed in the Schwebebahnpark (Am Stationsgarten). Equally eye-catching is the nearby imposing neo-Gothic town hall of Vohwinkel (1897–99, Rubensstr. 4).



Kaiserstraße and Sonnborner Straße once merged imperceptibly, but in the 70s the Sonnborn autobahn intersection cut through this part of the city. A 485-metre section of the track had to be raised by 2.2 metres so that the trains could pass over the intersection. The view from the trains of the tangle of motorway arms is impressive.

04 SONNBORNER STRASSE

At the main church in Sonnborn (1922–26), the supports and rails make a turn over the wide road junction and take the suspension railway to the banks of the Wupper

05 ZOO/STADION

Built in 1881, Wuppertal's zoo in hilly terrain is considered one of the most attractively landscaped zoos in Germany (Hubertusallee 30). Impressive are the elephant enclosure and ARALANDIA, with an area of over 1000 m² one of the largest free-flight aviaries for macaws in Europe. From 1892 on, an area of imposing residences developed here, and in 1924 the football stadium was built (Hubertusallee 4). The massive Sonnborn railway viaduct to the north of the stadium is the only structure that passes over the suspension railway.

FFT he monorail train squeezes through a sea of buildings above Kaiserstraße in Vohwinkel

RIGHT Nucleus of a worldwide company: Bayer has prepared for the future by investing in its Wuppertal

OG VARRESBECKER STRASSE

In 1863 Friedrich Bayer senior founded his paint factory in Wuppertal-Heckinghausen Three years later, he moved the headquarters to Elberfeld. This site on a large area below the suspension railway is where the worldwide company Bayer originated.

07 WESTENDE

Westende is one of a number of stations with a modern steel and glass construction designed by the architects Jaspert + Seffens in Cologne. It is primarily the stop for the Bayer plant and is close to the valley's narrowest point, which was the western end of Elberfeld. The sturdy building nearby was originally a brewery, later a wine merchant's and is today the event location U-Club.











With its depot and workshop, the suspension





09 ROBERT-DAUM-PLATZ

Wuppertal has one of Germany's largest areas of listed-building residences, the Briller Viertel to the north of the monorail station. Those who lived here include the poet Else Lasker-Schüler, the chemist Carl Duisberg, the conductor Hans Knappertsbusch and the former president of the Federal Republic Johannes Rau. Further east is the Ölberg with its listed apartment blocks, one of the city's fashionable areas. At the foot of this hill in Luisenstraße and Friedrich-Ebert-Straße is a district popular for its restaurants and shops around the Basilica of St. Lawrence, built in the neo-classical style (1828–35).

ABOVE LEFT Lindy Hop dancers of the "Swing Youth" in the beer garden of the popular café Simonz

BELOW LEFT The Stadion am Zoo with its listed-building façade is where the football team Wuppertaler Sportverein plays its home matches

11 WUPPERTAL HBF/DÖPPERSBERG

Döppersberg, with the main train station and a former administration building of the German railway, is the nucleus of an urban renewal programme. The area has been redeveloped to include a bus station, underground car park, and a forecourt with a new bridge and business premises. The trains pass overhead and through an arch into the station in the Köbo-Haus, and this is where Elberfeld's pedestrian area begins with the Von der Heydt Museum, highly regarded far and wide (Turmhof 8), and to the north the ornate "Fountain of Neptune" in front of the former town hall of Elberfeld (1900, Neumarkt 10).

ABOVE RIGHT Modern office blocks are filling vacant sites, giving the city a new look

BELOW RIGHT Döppersberg has been redeveloped as an attractive and inviting modern gateway to the city centre









07	08	9	10	E 11	12	13	1 4	1 5	1
DE	PESTALOZZI- STRASSE	ROBERT-DAUM- PLATZ	OHLIGSMÜHLE/ STADTHALLE	WUPPERTAL HBF/ DÖPPERSBERG	KLUSE	LANDGERICHT	VÖLKLINGER STRASSE	LOHER BRÜCKE/ JUNIOR UNI	ADLERBRÜCKE/ OPERNHAUS



08 PESTALOZZISTRASSE

Arrenberg, once a working-class district, has developed into a fashionable area. Around the former hospital Sauerbruch-Klinik (now the "Arrenberg'sche Höfe"), a new urban quarter is being created where people live, work and spend their free time. The factory buildings in Moritzstraße, where Elba once produced ring binders, are now used by, among others, the local radio station Radio Wuppertal and the coworking space codeks.

ABOVE One of the new trains in front of the renovated St. Laurentius-Schule at Robert-Daum-Platz

10 OHLIGSMÜHLE/STADTHALLE

The high-rise savings bank (Sparkasse) towers above the station Ohligsmühle, a modern construction built in 1982. Higher up on the Johannisberg stands the Historische Stadthalle, a magnificent concert hall praised for its acoustics and dating from 1900.

The adjacent indoor swimming pool in the architectural style of the 50s is known as the Schwimmoper ("swimming opera house"), so called because it was built at the same time as the new opera house in Barmen and on a site in Elberfeld that was a possible alternative.

The trains run close to a former factory, the Baumsche Fabrik, a reminder of the time when Germany's biggest trading centre for textiles was here in Hofaue. Postcards simply addressed "Hofaue" reliably reached their addressee. The next station is Kluse, a modern steel and glass construction built in 1999.

13 LANDGERICHT

In order to meet modern requirements, the art nouveau station Landgericht was replaced by a new one in the local style of half-timbered buildings that preserved the original design. It is enhanced optically by the imposing façade of the Landgericht, one of the oldest law court buildings in Germany (1848–1854, Eiland 1).

14 VÖLKLINGER STRASSE

As with Landgericht, this is a reconstruction of the original station design.

15 LOHER BRÜCKE/JUNIOR UNI

The station Loher Brücke offers the quickest access to the Junior Uni, a privately-financed educational institution for children and young people that is unique in Germany (Am Brögel 31). WWW.JUNIORUNI-WUPPERTAL.DE

RIGHT The Junior Uni is an education and research in stitute for children and youngsters between 6 and 18

TS ABOUT THE SUSPENSION MON

ите LENGTH 13.3 km, including 10 km ve the Wupper JOURNEY TIME abou ites, incl. stops at the 20 stations е**р** 65 kph (speed limit 60 kph) **LENG THE CARRIAGES** 24 M **WEIGHT** 40 t (fu ed). 45 seats and room for 96 star engers NUMBER OF PASSENDERS ar age of 89,000 on working days, 2



anning of a mammoth reco ion programme for the suspensic orail system, including the supp l stations, began in 1995. Key aspe re safety and modernization. In De 2015 the first of the new generatio ges was delivere



16 ADLERBRÜCKE/OPERNHAUS

The opera house, built in 1905, destroyed in the war and rebuilt between 1954 and 1956, is the main venue for performances by the theatre company of the "Wuppertaler Bühnen", to which the world-famous Dance Theatre (Tanztheater Wuppertal Pina Bausch) belongs (Kurt-Drees-Straße 4).

The Museum Industriekultur Wuppertal next door incorporates a residence owned by the family of Friedrich Engels and the Museum of Early Industrialization (Engelsstr. 10). The area includes a small theatre, the "Theater am Engelsgarten", and the train station in Barmen with a former entrance hall now used as an event location.

17 ALTER MARKT

Alter Markt is the gateway to the pedestrian area in Barmen with Wuppertal's city hall (1908-21, Johannes-Rau-Platz). The former indoor swimming pool (1881/82) behind it is now a restaurant (Wuppertaler Brauhaus) and one of the most popular places to eat and drink in Barmen.

8 WERTHER BRÜCKE

Here too, the striking art nouveau station has been replaced by one modelled on the original design. It provides the quickest access to the former Hall of Fame (Ruhmeshalle, 1900), now called the Haus der Jugend (Geschwister-Scholl-Platz 4–6) and housing a concert venue and an art gallery (Kunsthalle).





ABOVE The station Oberbarmen is the eastern end of the suspension railway. The trains have to turn around here

ABOVE LEFT Wuppertal's imposing city hall in the centre of Barmen

BELOW LEFT Historic façades are typical of many parts

sum Produced by Wuppertal Marketing GmbH Werth 96, 42275 Wuppertal, Tel. +49 (0)202 / 563-4097 info@wuppertal-marketing.de pesign & TITLE PAGE PHOTOGRAPH Illigen Wolf Partner With generous support from the company Vorwerk & Co. KG. Pocket Card is a protected product (www.pocketcard.de)

CTS ABOUT THE CITY

ppertal covers an area of almost 000 m². Woodland and public gree aces account for a third of this. The po ation of Wuppertal reached its highes pint of 423,000 in 1963. When Wupper s formed in 1929, it had 415,000 inha nts, and today it has almost 360,000 city is divided into the ten districts nwinkel, Elberfeld-West, Elberfeld, U ndahl-Katernberg, Barmen, Oberbar ckinghausen, Langerfeld-Beyenburg nsdorf and Cronenberg.





The architectural landmark here is the onion dome of the church (Alte Kirche Wupperfeld, 1779–85, Bredde 69). Nearby is the "Kulturzentrum Immanuel", the former church Immanuelskirche (1867–69, Von-Eynern-Straße 73), with excellent acoustics and highly regarded as a concert venue.

20 OBERBARMEN/BERLINER PLATZ

The terminus at the eastern end of the suspension monorail also has a large depot where trains remain overnight. Nearby is a structure symbolizing development, a new beginning





and renewal in this eastern part of the city: the gasometer. On its roof, almost 70 metres up, are a skywalk and a chapel for weddings. The interior of the gas holder has a Visiodrome – a pillar-free space 38 metres in diameter and 47 metres high equipped with screens and high-performance laser projectors that present dream worlds as projection shows on Europe's largest 360° screen, with viewers in the middle of a unique show experience. This listed building also has a restaurant and exhibition space.







ABOVE LEFT The Engels-Haus is part of the Museum Industriekultur, which includes the Museum of Early Industrialization

LEFT Spectacular at night too: the station Werther

ABOVE The gasometer in Heckinghauser



Spektakuläre Proiektionsshov und Ausstellungen auf Europas größter 360°-Leinwand

www.visiodrom.de

UP ON THE HILLS AND AT THE CITY'S BORDERS

The suspension monorail gives access to places in the valley, providing a convenient onnection between Vohwinkel and Oberbarmen, but there are attractive parts of Vuppertal some distance from the track. wo of these are Beyenburg and Langerfeld, hich have very different traditions. Langereld was a centre of ribbon making, and today there are firms still producing some of their ribbons on historical looms and using traditional patterns and techniques from the heyday of the textile industry.

Beyenburg developed from 1296 around a monastery of the Crosiers (Brethren of the Holy Cross). The Gothic monastery church

From about 955 existence of a fortified sett-

Around 1070 Barmen first mentioned in his-

1298 Crosiers (Brethren of the Holy Cross)

1527 the Duke of Berg grants the bleachers

in the valley of the Wupper the sole right to

make linen yarn out of flax. They thus have a

monopoly guaranteeing an unparalleled rise

to economic prosperity. This right is the basis

for the development of the valley of the Wup-

19th century The growth of the textile indus-

try brings to the valley unprecedented econo-

mic growth. Road and railway networks are

1808 Barmen is given the status of a town.

per into a centre for the textile industry.

1610 Elberfeld is granted a town charter.

DATES IN HISTORY

found a monastery in Beyenburg.

lement Burg Elberfeld.

torical documents.

built

is reflected picturesquely in a lake used for water sports (Beyenburger Freiheit, bus 616, 626 from the station Oberbarmen).

Ronsdorf and Cronenberg are on the southern uplands above the Wupper. Cronenberg was a centre for the production of tools as early as the Middle Ages and its half-timbered buildings, water-powered drop forges and grindstones are reminders of this tradition, but Ronsdorf was not founded until the 18th century, its nucleus the settlement of the Ellerianer, a sect that formed around Elias Eller and his wife Anne von Büchel. Bus routes to Ronsdorf 636, 646 and 666, to Cronenberg 64, 65 and 625.

1815 The Grand Duchy of Berg becomes part

of Prussia. 1863 Friedrich Bayer and Johann Friedrich Weskott found the Bayer factory in Heckinghausen

1900 Kaiser Wilhelm II visits the towns on the

1901 Following test runs in the years before the suspension monorail is opened on March

1929 To simplify administration tasks and reduce costs, the communities along the Wupper are united to form a city (August 1st). The city is named Wuppertal in 1930.

The water power of the Wupper was in all respects the formative element. It is the basis of Wuppertal's unique industrial history, it cut valleys into hills, and it made Wuppertal refreshingly greener than almost every other German city. Open spaces alternate with narrow sections, hills with valleys, tranquillity with bustle, and village character with city flair. The many contrasts have created contradictions constituting the city's special charm, which always fascinates visitors. A trip on the suspension railway offers immediate entry to this world.

Those who stay longer can use one of the many flights of steps for which Wuppertal is well known to climb from the valley of the Wupper to the higher parts and visit further attractions that the city offers.

CULTURE

THEATRES AND CONCERT HALI

Elberfeld's Historische Stadthalle (1900) or the Johannisberg with excellent acoustics and grandiose architecture is one of the world's foremost concert halls and the main venue



Universitätsklinikur

Wuppertal

Campus Wuppertal-Elberfeld

Arrenberger Str. 20 | 42117 W Talafan (0202) 804-0

Campus Wuppertal-Ronsdorf

m Saalscheid 5 | 42369 Wupp Telefon (0202) 2463-2088

ler VAMED Rehaklinik Bergis

www.helios-gesundheit.de/wupp

ALL AND AND

• Der Online-Marktplatz für Wuppertal • Über 70 Anbieter:innen aus Einzelhandel, Gastronomie und Dienstleistung • Große Auswahl lokaler Produkte und Geschenkartikel





for concerts given by the Wuppertal Symphony Orchestra. The most important venue for plays, operas and theatre dance is the opera house in Barmen (built in 1905 and renovated 1954–56). Just a few minutes' walk away is a second stage in the "Theater am Engelsgarten". Tickets for performances of the "Wuppertaler Bühnen" are available from the Kulturkarte (Kirchplatz 1), ticket and season ticket hotline: +49 (0)202 / 563-7666

24 58 90 WWW.STADTHALLE.DE

MUSEUMS

The Von der Heydt Museum, built in 1842 as the town hall, has a floor-space of 7000 m² and displays paintings, sculptures and graphics from the 17th century to the present. It also presents temporary exhibitions of international significance, and the Kunsthalle in Barmen shows the work of young artists.

LEFT The Historische Stadthalle, opened in 1900 to mark the visit by Kaiser Wilhelm, is regarded as one of the world's finest concert halls

RIGHT In the Sculpture Park created by the artist Tony Cragg. sculptures (here "Three Columns") contrast with the lush vegetation



WUPPERTALER BÜHNEN

Opera House, Kurt-Drees-Str. 4 (a three-minute walk from the station Adlerbrücke or Alter Mark), telephone +49 (0)202 / 569-4444 Theater am Engelsgarten: Engelsstraße WWW.WUPPERTALER-BUEHNEN.DE

HISTORISCHE STADTHALLE

Johannisberg 40 (a five-minute walk from the station Ohligsmühle), telephone +49 (0)202 /



VON DER HEYDT-MUSEUM

Turmhof 8 (a five-minute walk from the station Ohligsmühle or Hauptbahnhof/Döppersberg), telephone +49 (0)202 / 563-6397, open Tuesday, Wednesday and Friday to Sunday 11–18 and Thursday 11–20 WWW.VON-DER-HEYDT-MUSEUM.DE

HAUS DER JUGEND AND KUNSTHALLE

Geschwister-Scholl-Platz 4-6 (a five-minute walk from the station Werther Brücke), occasional exhibitions

MUSEUM INDUSTRIEKULTUR WUPPERTAL

The Museum of Early Industrialization is closed for renovation until autumn 2023. The Engels-Haus is open. Information: Engelsstra-Be 10 (a three-minute walk from the station Adlerbrücke), telephone +49 (0)202 / 563-4375 WWW.MI-WUPPERTAL.DE

SCULPTURE PARK WALDFRIEDEN

In 2008 Tony Cragg opened the Sculpture Park Waldfrieden in the grounds of a listed building, the Villa Herberts. On display are his works, those of other sculptors, and special exhibitions of work by other artists. Hirschstraße 12 (a 20-minute walk from the station Landgericht, bus 628 from Kluse), telephone +49 (0)202 47 89 81 20

WWW.SKULPTURENPARK-WALDFRIEDEN.DE



LEFT The "Theater am Engelsgarten" is the second venue of the theatre company that forms part of the "Wuppertaler Bühnen"

RIGHT Between 2014 and 2016, the "Nordbahntrasse" a disused railway line, was turned into a pedestrian, cycling and skating route through Wuppertal. The former stations are now popular meeting places

RELAXATION AND RECREATION

HARDT

The Hardt, on a hill overlooking Barmen and Elberfeld, is probably Wuppertal's most popular park. With its sunbathing lawns, café, barbecue area and open-air stage, it is appreciated above all by sun-lovers. The Botanical Gardens, 1.5 hectares and at the foot of the Elisenturm (1838), is the central feature of the Hardt. On its perimeter stands the 22-metretall Bismarckturm (1907), open in fine weather at the weekend for visitors to admire the view. WWW.WUPPERTALS-GRUENE-ANLAGEN.DE

BOTANICAL GARDENS

Elisenhöhe 1 (a 15-minute walk from the station Landgericht, bus 643 from the main station), telephone +49 (0)202 563-4206, April to September 7.30-19, Saturday and Sunday 9-19, March and October until 18.00, otherwise until 16.30

WWW.BOTANISCHER-GARTEN-WUPPERTAL.DE

ZOOLOGICAL GARDENS

Founded in 1881, the zoo has frequently seen alterations. The terrain has differences in height of 70 metres, with a bridge that is part of the "Samba-Trasse" passing over the outdoor enclosure for tigers. Hubertusallee 30 (a five-minute walk from the station Zoo/Stadion), telephone +49 (0)202 563-5666, daily 9–18, in winter until 17 WWW.ZOO-WUPPERTAL.DE

BARMER NORDPARK

Meadows, woods and a deer enclosure along the course of a stream. At the highest point are the Turmterrassen with facilities for sport and a play area. Highlight with spectacular view: the skywalk (a 30-minute walk from the station Werther Brücke, bus 332 from Alter Markt).

BARMER ANLAGEN

A park of 100 hectares (the second-largest privately-owned park in Germany with public access) that belongs to the Barmer Verschönerungsverein (a 20-minute walk from the station Alter Markt or Werther Brücke), access via An der Bergbahn (bus 640). A walk can be continued past the cemetery (Ehrenfriedhof) and through the woods of the Barmer Wald to the Toelleturm and the Vorwerk Park. WWW.BARMER-ANLAGEN.DE

RIGHT The Elisenturm stands next to the Villa Eller in the park called the Hardt and was once an obser vatory. Today it is a viewing point and a venue for wedding ceremonies

BURGHOLZ

This extensive forest includes a 250-hectare arboretum with exotic trees. The best starting point to explore it is the Forestry Education Centre (Waldpädagogisches Zentrum), Friedensstraße 69 (a 15-minute walk from the centre of Cronenberg, buses 64, 65, 625) WWW.WPZ-BURGHOLZ.DE


NÜTZENBERGPARK

Parkland around the Weyerbuschturm (1897) with an adventure playground, climbing park, sunbathing lawn, areas for sport and games (about a 10-minute walk from the station Westende to the lower end of the park).

NORDBAHNTRASSE

The 23-kilometre-long Nordbahntrasse is part of a former railway line turned into a recreation and cycle path. Highlights along its route include the former stations, among them Mirke (café, Creative Centre and "Utopiastadt") and Wichlinghausen with Germany's biggest parkour course

WWW.NORDBAHNTRASSE.DE



the emperor's carriage, a ca the 1900 series, start at the stat vinkel Information and reserva

pertal Touristik Freiheit 23 phone +49 (0)202 563-2180 and -

www.kaiserwagen.de



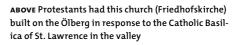
SCIENCE, THE ECONOMY AND RESEARCH

Woodchip paper, Aspirin, the Thermomix and the Kobold vacuum cleaner – Wuppertal firms have established makes and products considered leaders on the world market. Typical of Wuppertal's economy is the strength of its medium-sized businesses renowned for reliability and innovation. Market leaders such as Bayer and Vorwerk look back on a long tradition, and newcomers such as Riedel Communications have achieved impressive success in just a few years.

Wuppertal's significance for research and development is demonstrated by Bayer's Research Centre, the Wuppertal Institute for Climate, Environment and Energy, and its university (Bergische Universität), which was founded in 1972 and has eight faculties and a School of Education.

The main university buildings, including the library and refectory, are on the Grifflenberg campus high above Elberfeld. Other locations are the Freudenberg and Haspel campuses. In various ranking lists, the university has received extremely good ratings in recent years.





BELOW LEFT More than 22,000 students study at the University of Wuppertal

BELOW The monastery church in Beyenburg is reflected in a lake rich in fish that is fed by the Wupper



CHURCHES AND CEMETERIES

Wuppertal does not have one main cemetery but instead about 50 small ones with a combined area of 160 hectares. The large number is a special feature and due to the city's many religious communities. Several of the cemeteries have graves with fine examples of stonework from the 19th and early 20th centuries, for example the Unterbarmer Friedhof (Am Unterbarmer Friedhof, a 10-minute walk from the station Völklinger Straße) and the cemetery on Norrenberg (Theodor-Fontane-Straße, a 15-minute walk from the station Oberbarmen).

A city of religious communities and churches, Wuppertal is logically also a city of church towers. Perhaps the finest are those with an onion dome such as the Reformierte Kirche in Solinger Straße in the centre of Cronenberg (dome dating from 1776), the Alte lutherische Kirche am Kolk in Morianstraße in Elberfeld (1774) and the Alte Kirche Wupperfeld in Bredde in Wichlinghausen (1779-85). Other important churches include the neo-classical Basilica of St. Lawrence on Laurentiusplatz in Elberfeld, the CityKirche on Kirchplatz, the Friedhofskirche in Hochstraße, the village church in Schöller and the monastery church in Beyenburg.

The Gemarker Kirche in Zwinglistraße has special historical significance as the place where the "Barmer Theologische Erklärung" was drawn up in 1934. Next door is the synagogue, opened in 2002. The mosque in Gathe in Elberfeld and the Buddhist stupa in Heinkelstraße in Unterbarmen are reminders that other religious communities play an active part in the cultural life of the city.









SIE SCHWEBEN. WIR VERSICHERN MachenWirGern

rmenia I Tel.: 0202 438-2250 armenia-Allee 1 | 42119 Wuppertal ww.barmenia.de | info@barmenia.de